TOWN OF NEW FAIRFIELD NEW FAIRFIELD BEACH HOUSE RENOVATION

180 RT. 39 TOWN PARK
CANDLEWOOD LAKE, NEW FAIRFIELD, CT 06812

FRIAR PROJECT NO. 2023-015A
PLANNING & ZONING SET
SEPTEMBER 15, 2023

ARCHITECT

FRIAR ARCHITECTURE 21 TALCOTT NOTCH ROAD FARMINGTON, CT 06032

MEP / FP ENGINEER

RZ DESIGN ASSOCIATES, INC. 750 OLD MAIN STREET, SUITE 202 ROCKY HILL, CT 06457



CIVIL ENGINEER

ARTEL ENGINEERING GROUP, LLC 304 FEDERAL RD STE 308 BROOKFIELD, CT 06804

ENVIRONMENTAL ENGINEER

EAGLE ENVIRONMENTAL, INC. 8 SOUTH MAIN STREET, SUITE 3 TERRYVILLE, CT 06786





NEW FAIRFIELD BEACH HOUSE REPLACEMENT

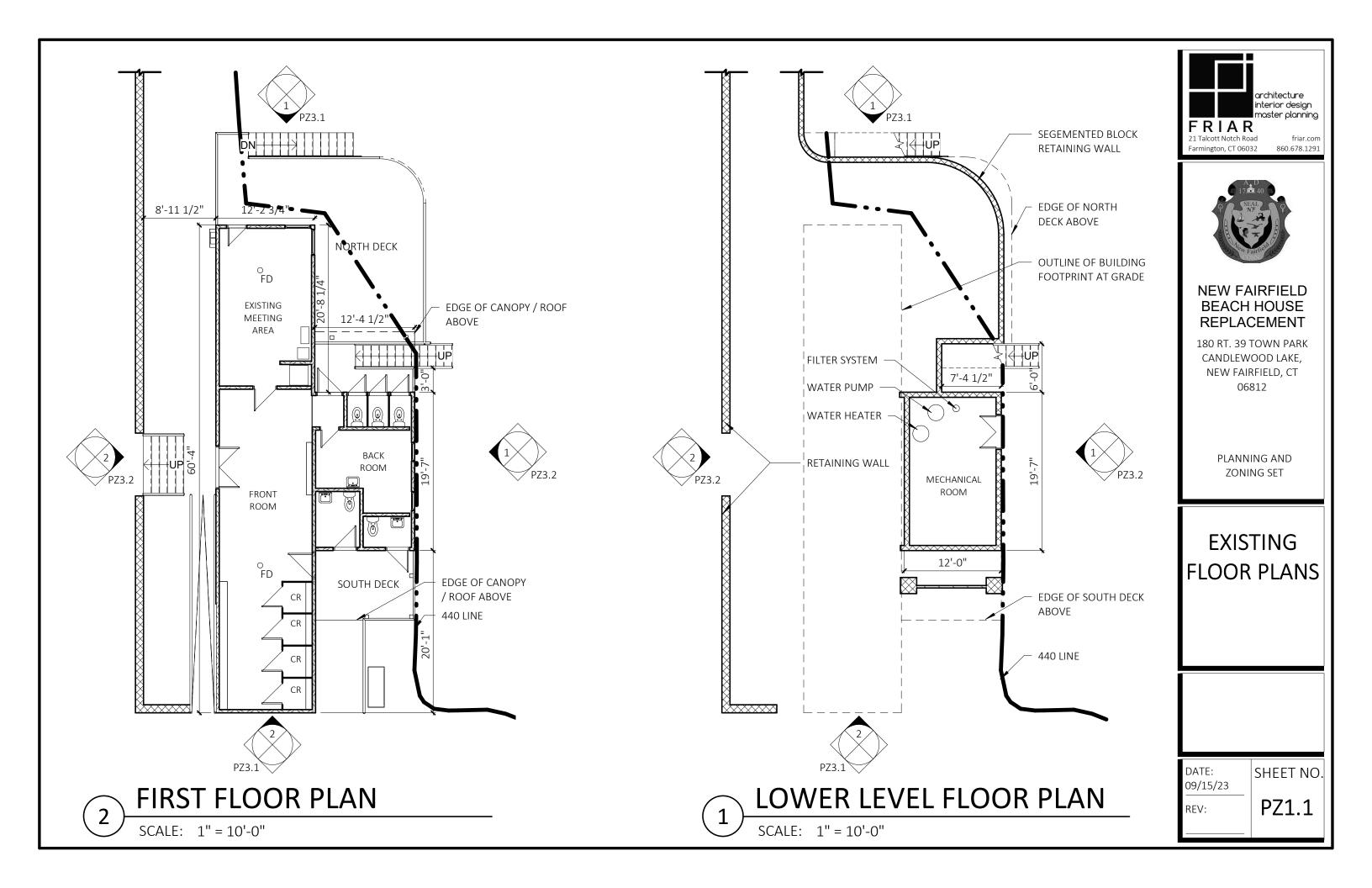
180 RT. 39 TOWN PARK CANDLEWOOD LAKE, NEW FAIRFIELD, CT 06812

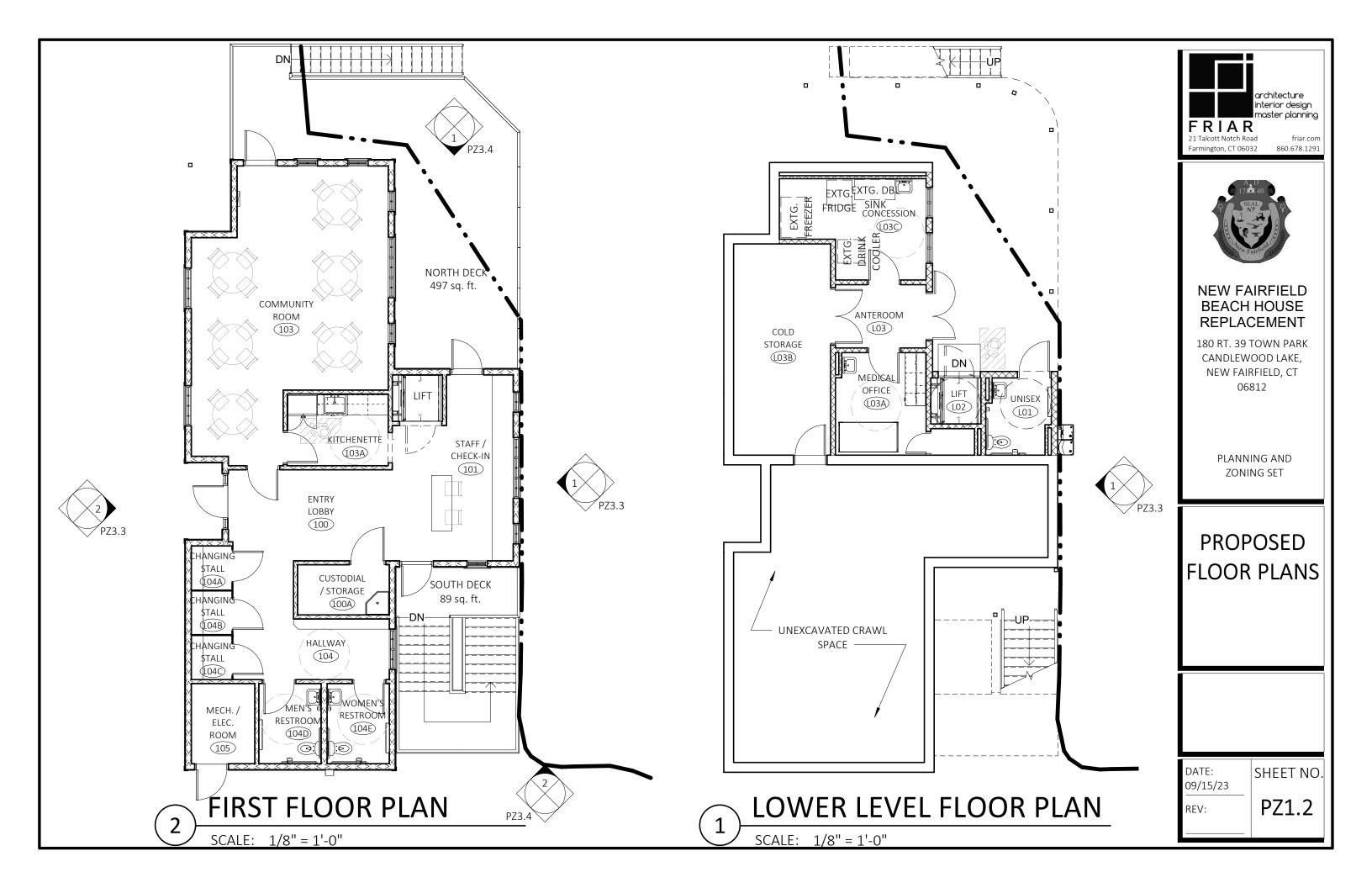
PLANNING AND ZONING SET

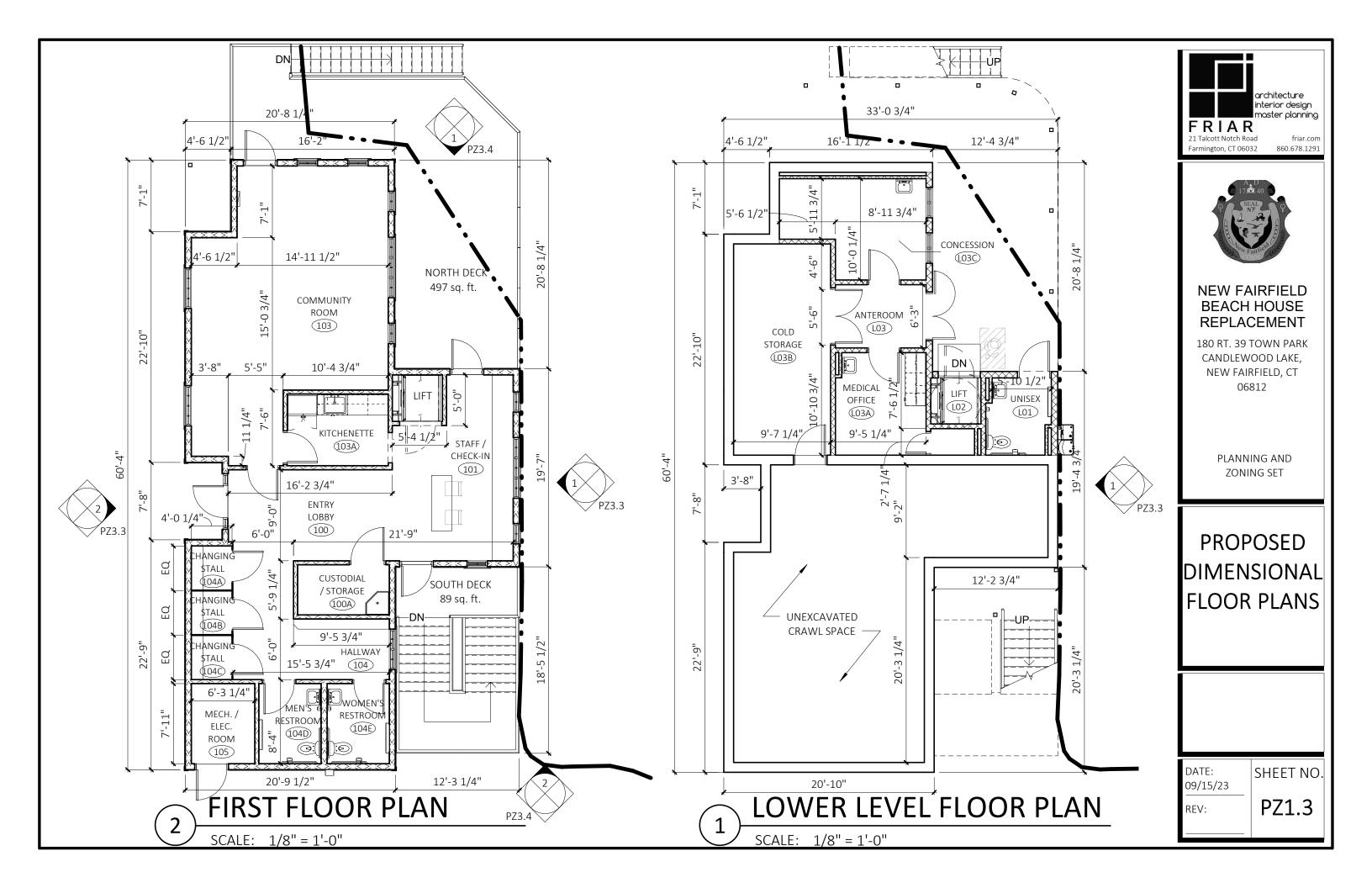
PLANNING & ZONING SET COVER SHEET

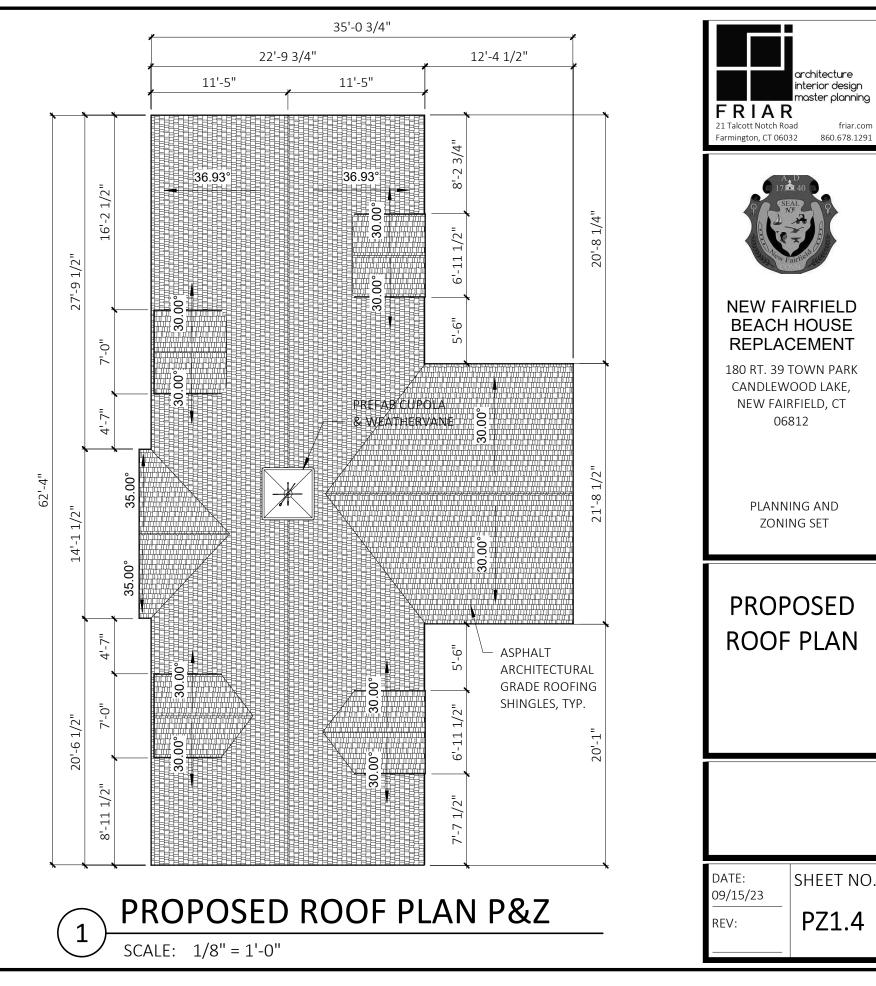
DATE: 09/15/23 SHEET NO.

PZ0.0













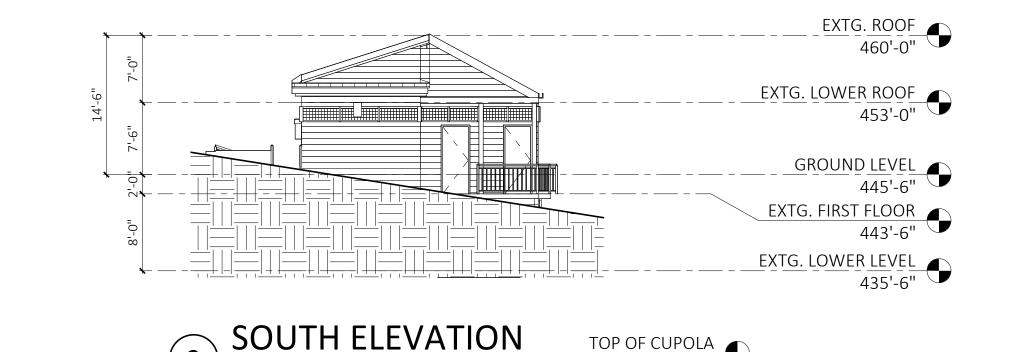
NEW FAIRFIELD BEACH HOUSE REPLACEMENT

180 RT. 39 TOWN PARK CANDLEWOOD LAKE, NEW FAIRFIELD, CT 06812

> PLANNING AND **ZONING SET**

PROPOSED ROOF PLAN

PZ1.4

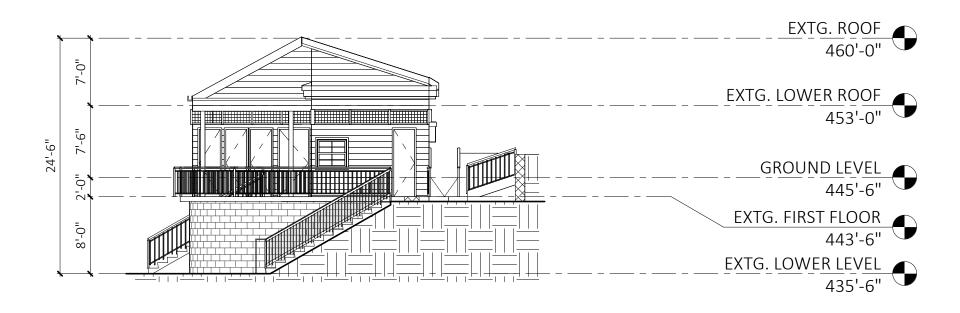


SCALE: 1" = 10'-0"

NORTH ELEVATION

SCALE: 1" = 10'-0"

TOP OF CUPOLA 472'-1 7/8"







NEW FAIRFIELD BEACH HOUSE REPLACEMENT

180 RT. 39 TOWN PARK CANDLEWOOD LAKE, NEW FAIRFIELD, CT 06812

PLANNING AND ZONING SET

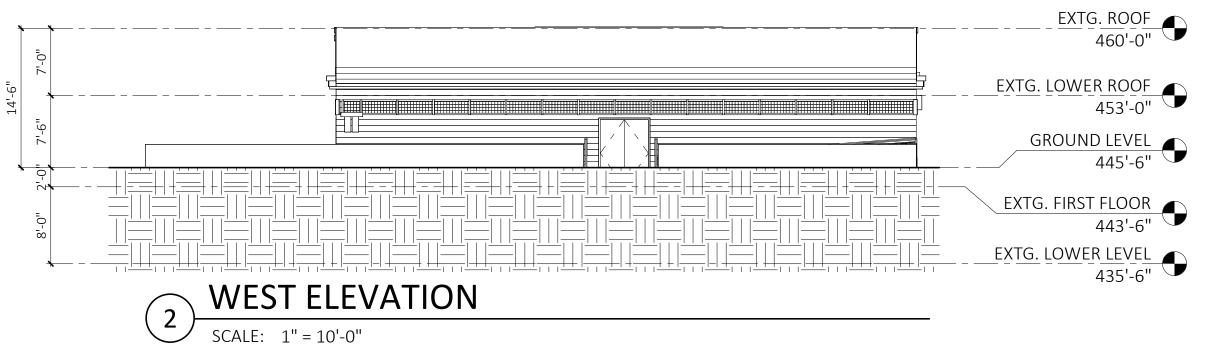
EXISTING ELEVATIONS

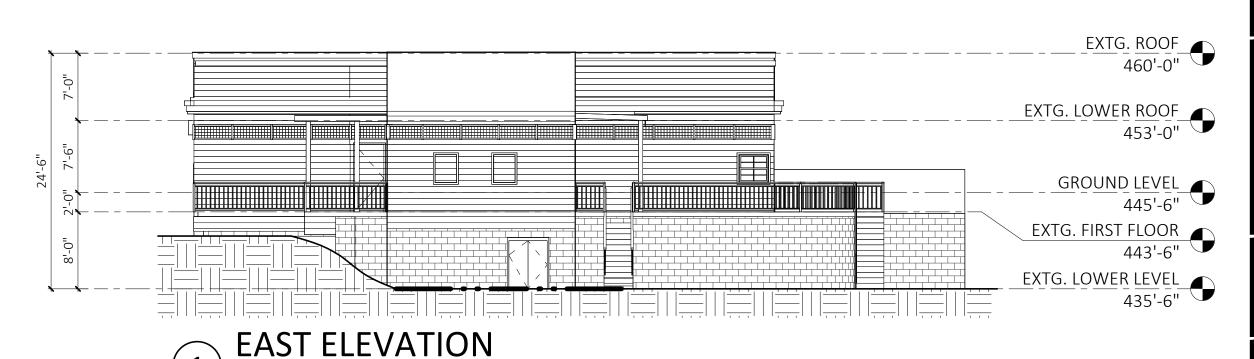
DATE: 09/15/23

REV:

PZ3.1

SHEET NO.





SCALE: 1" = 10'-0"





NEW FAIRFIELD BEACH HOUSE REPLACEMENT

180 RT. 39 TOWN PARK CANDLEWOOD LAKE, NEW FAIRFIELD, CT 06812

PLANNING AND ZONING SET

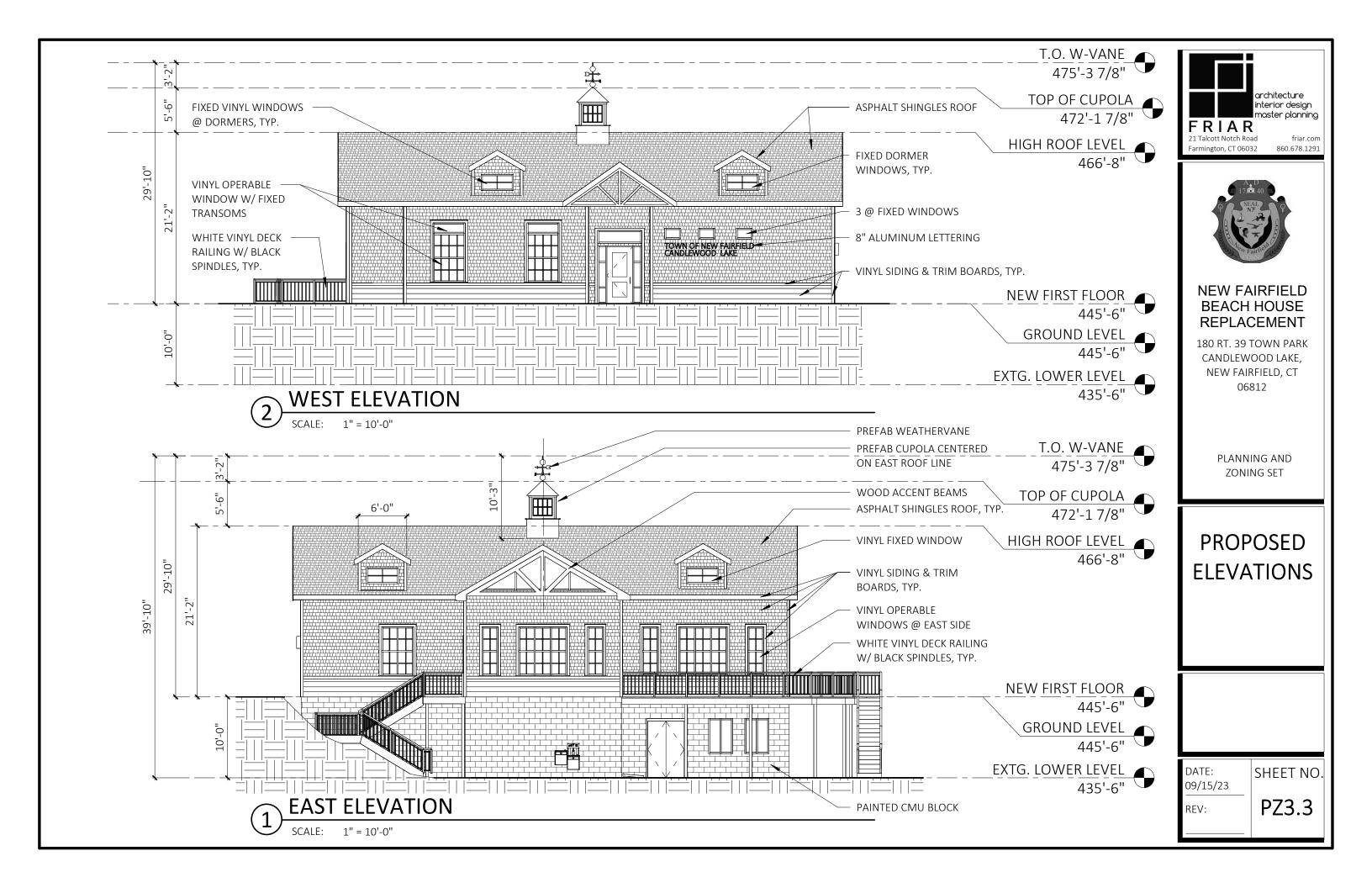
EXISTING ELEVATIONS

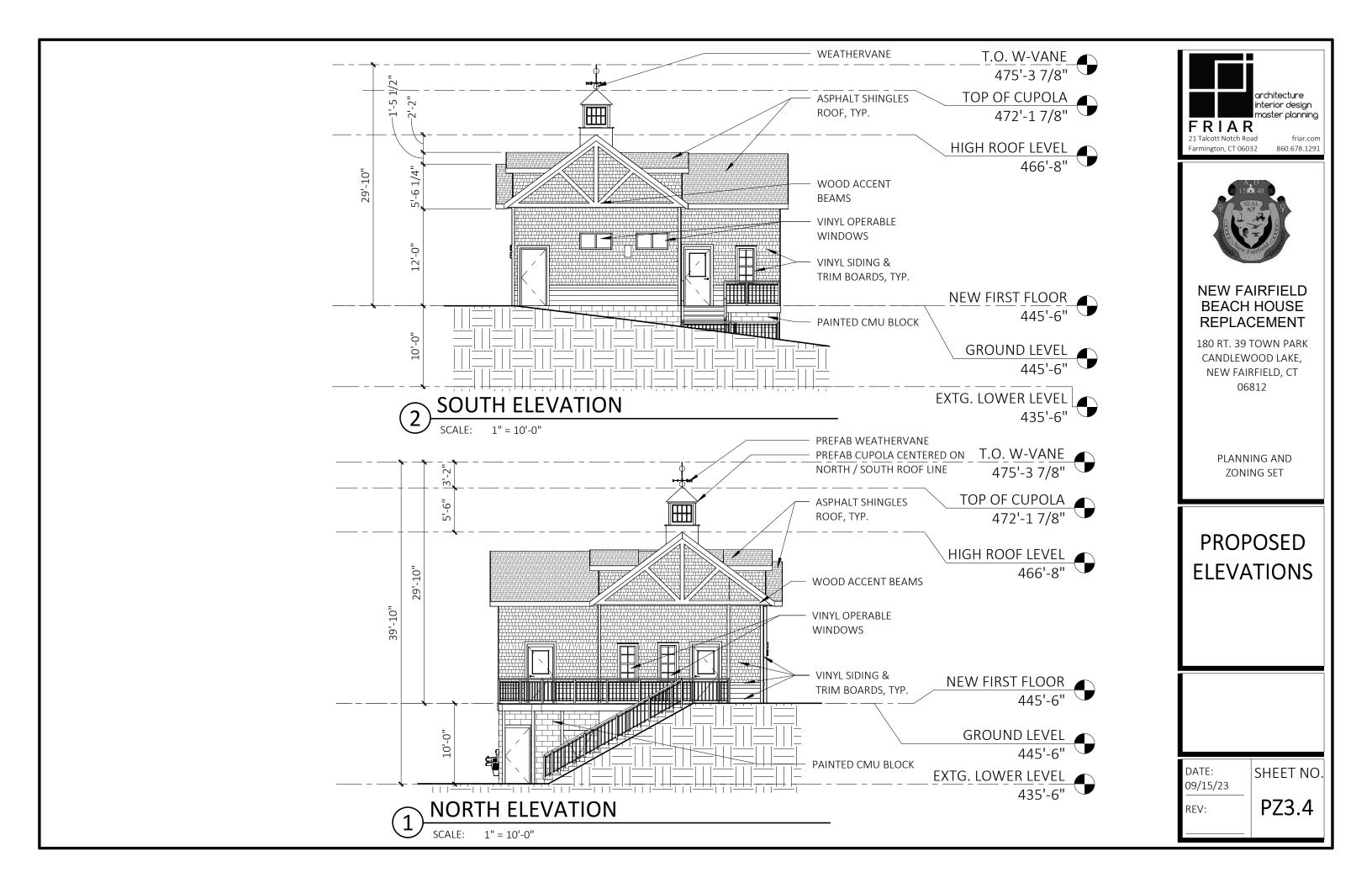
DATE: 09/15/23

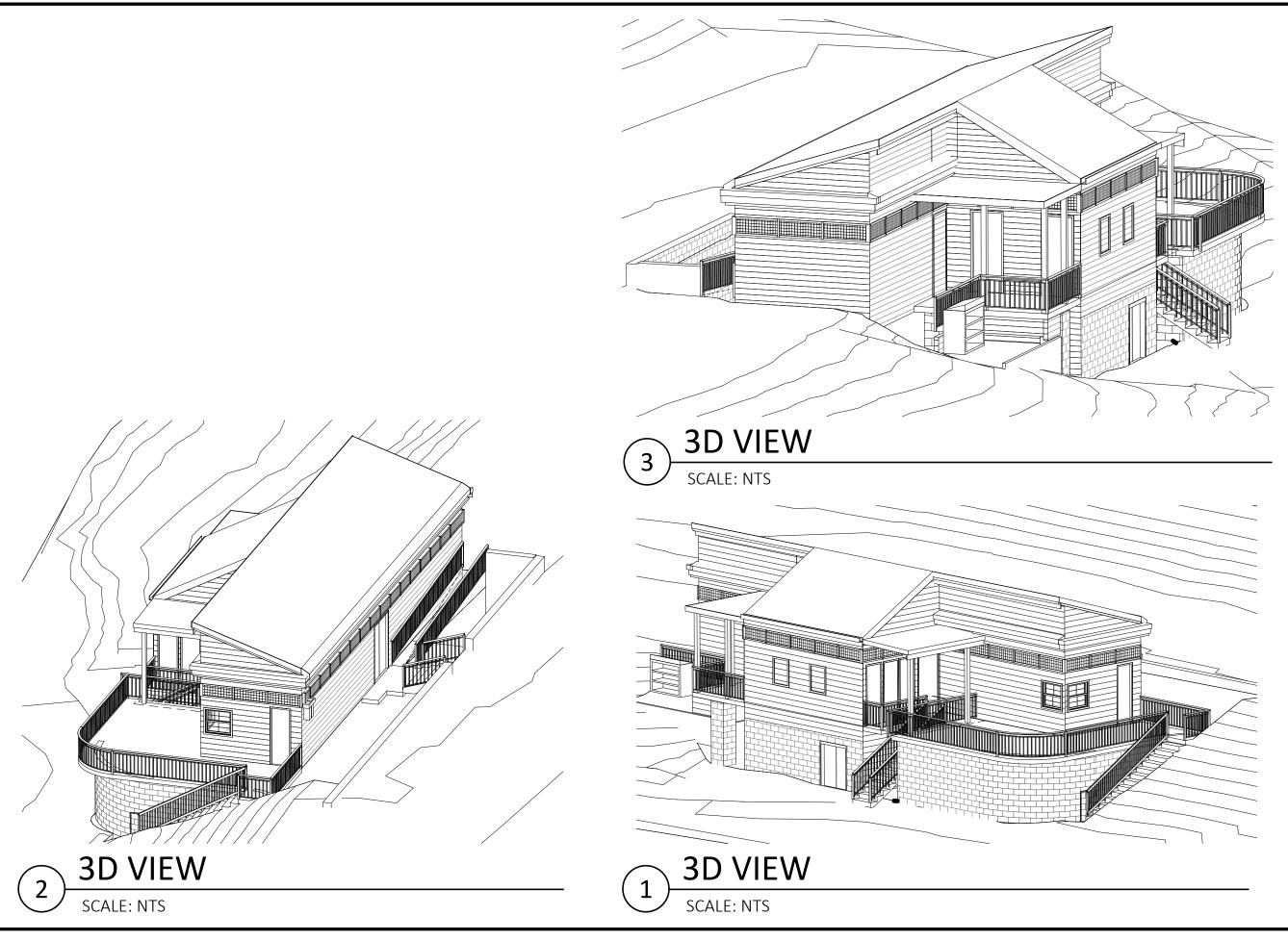
REV:

SHEET NO.

PZ3.2











NEW FAIRFIELD BEACH HOUSE REPLACEMENT

180 RT. 39 TOWN PARK CANDLEWOOD LAKE, NEW FAIRFIELD, CT 06812

PLANNING AND ZONING SET

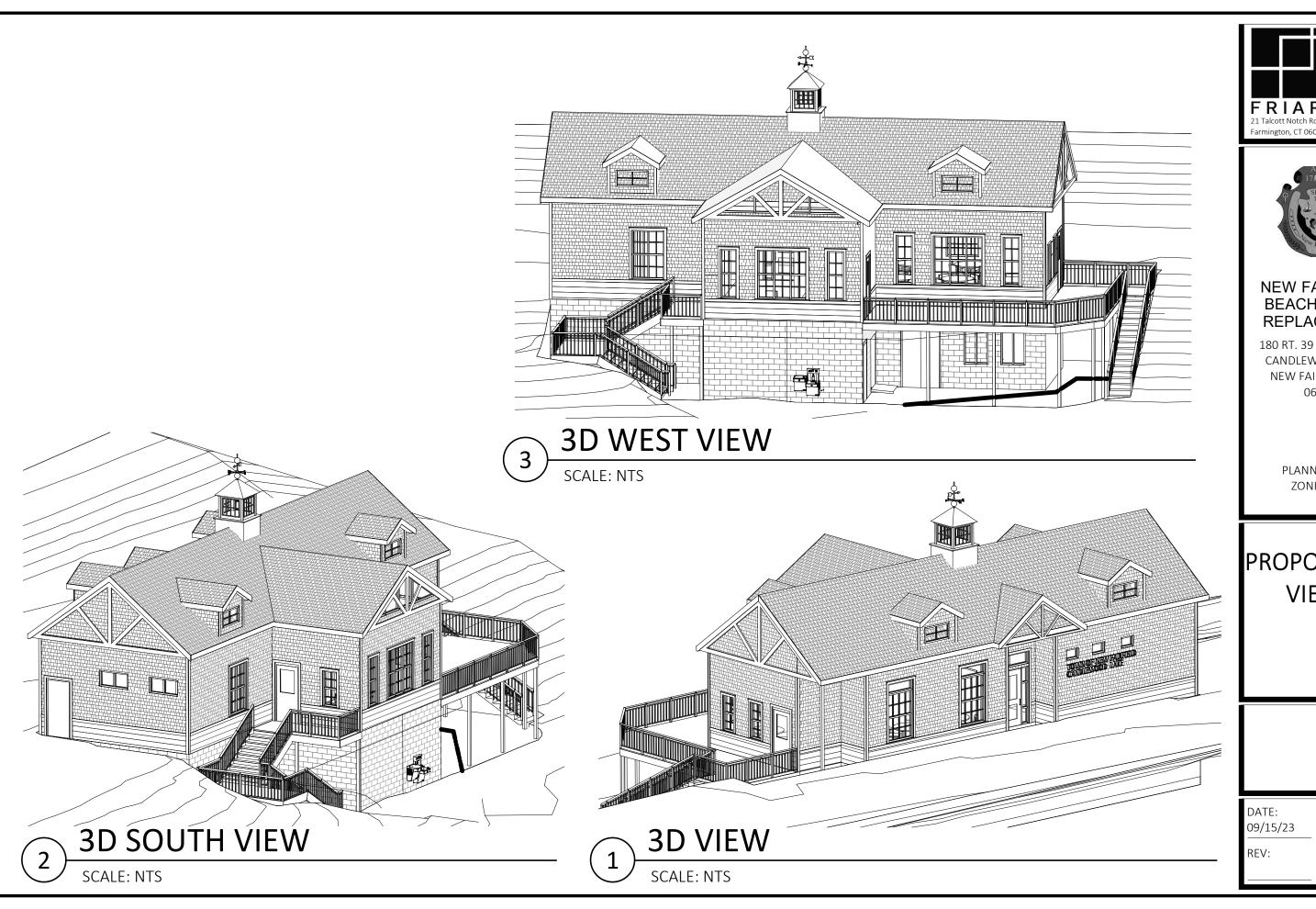
EXISTING 3D VIEWS

DATE: 09/15/23

REV:

SHEET NO.

PZ3.5







NEW FAIRFIELD BEACH HOUSE REPLACEMENT

180 RT. 39 TOWN PARK CANDLEWOOD LAKE, NEW FAIRFIELD, CT 06812

> PLANNING AND ZONING SET

PROPOSED 3D **VIEWS**

SHEET NO.

PZ3.6